New Boston Cemetery Maps – Cemetery Road Cemetery

Maps downloaded from https://www.newbostonnh.gov/cemetery-trustees/pages/maps-memorial-day-flags . This page also has links to other New Boston (NH) cemeteries:

- Bunker Hill Cemetery
- Dennison Road Cemetery
- Eaton Cemetery
- North Side Cemetery

The link was updated for the town's new website in 2018; if it changes again please locate cemetery information by searching for "Cemetery Trustees" under "Boards and Committees".



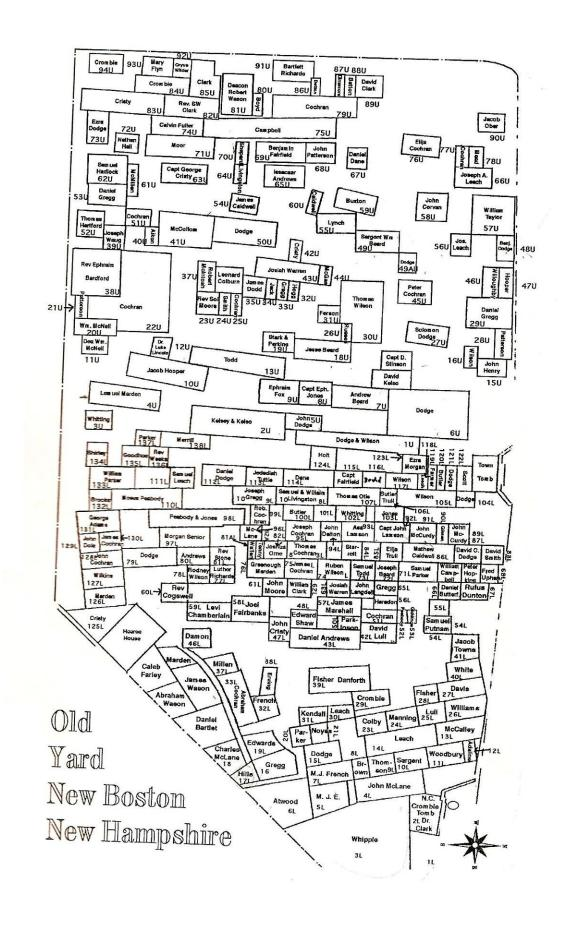
From the center of New Boston, go up Meetinghouse Hill Road to your first right on Cemetery Road. The main gates to the cemetery will be on your right, at the lower right corner of the "Old Cemetery" as shown in the satellite photo above. The oldest gravestones will be found in this section of the cemetery.

If you are looking for a specific gravestone, you may find its location in "Cemetery and Burial Ground Records", a document posted at http://www.newbostonhistoricalsociety.com/links.html. This document was created in 1994 by Lisa Johnston and William Savoy for the Historical Society. The authors used Town Reports and other historical sources. The original computer file was lost; it was recreated in 2018 by Jennifer Allocca. We have made efforts to verify the contents of this list but it is not 100% accurate or complete.

How to read "Cemetery and Burial Ground Records":

The entry for Louisa L. Andrews that shows her Burial Date is 1922, her age at time of death was 67-4-27, her gravestone is located in OYU-65-, and there is an "X" indicating that her headstone was still standing in 1994. The authors indicated that "Burial Date" is not necessarily the year this person died. Her age is expressed in Year-Month-Day format: Louisa was 67 years, 4 months and 27 days old when she died. "OYU-65-" means that she was buried in the "Old Yard – Upper section". You will see that plot numbers in the Old Yard map have a "U" or "L" suffix for Upper or Lower section.

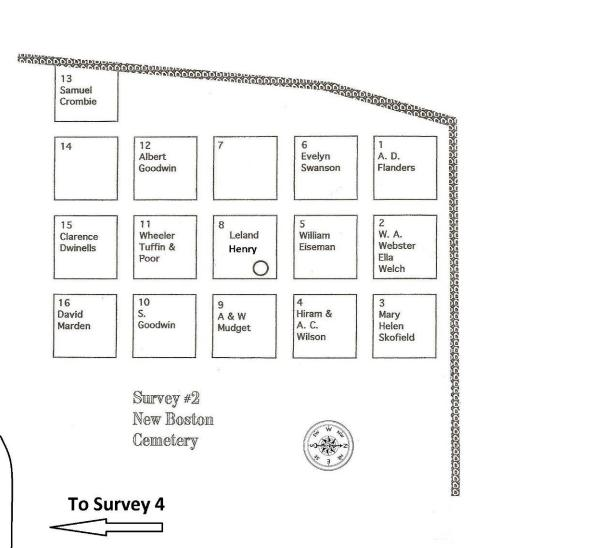
Maps for the Old Yard (Old Cemetery) and Survey Maps 1-8 are included on the following pages.



1		65	64	33	32	1	
Jacob Ober	R		S.L.	Allen	Richard	B. & D.	
		Andrew Blaisdell	Marden	Dodge	Batten	Stanley	
	ROAD					L	
	0	66	63	34	31	2	
		Mrs					
		Harriet Wason	William Woodbury	Rodney McLane	George Neville	JM Cree	
		W door					
		69 White	62 J.	35 Presb.	30 O	3 1.	
		Parker	Smith	Socoety	W.E. Andrews	Andrews	
				·····			
William		68 Fairfield	61 J.C.	36 C. Goodwin	29 J. W. Andrews	4 Guy ? O	
Taylor		railieid	Andrews	GOOGWIII	Allorens	Hunter	
Lot		69	60	37()	28	5	
						1.1.	
		Sidney Hills	D. B. Lovering	Levi Dodge	Almus Warren	John Root	
		111110	Lovering	Dodge			
		4	59	38()	27	6	
		70	29	300	21	0	
		Colby & Whittemore	John	Perley	F. A.	Upham	
Daniel Gregg		harry .	Dodge	Dodge	Greer		
Lot							
		71 J.N. Dodge	J. Gage	39 Averili	26 J Batchleder	7 John O Livingston	
						Livingston	
	ROAD	72	57 E.	40 Char.	25	8 S.	
		W. Beals	Woodward	Sargent	S. Jones	Brown	
			ren o	44		-0	
		73 H. E. Fox	56B S. Burnham	41	240	90	
		74	56A	H.D.	W. A.	Jacob	
			Philbrick	Gould	Orne	Langdell	
		75	55	42()	ල ²³	100	
//	,		Elias	Edward		Abner	
Town			Dickey	Langdell	Johonnett	Lull	
Tomb			,				
L		76 Ina M. Colby	54 Mary L. Fox	43 E.H. Parker	22 W. Burr	11 H.F. Warren	
11		COIDY	لــــــــــــــــــــــــــــــــــــــ	raikei	LDuit	- Waller	
7		77 Henry	53 Nancy	44 C.W.	21	12 Bernard	
- 1		Fox	Erving	Dodge	Kelso	Porter	
- 1							
- 1		78	52	45	O20O	O 13O William &	
- 1		Benjamin		Joanna	Julian & Solomon	Caleb	
- 1		Woodbury	Smith	Cristy	Dodge	Dodge	
- 1							
- 1	_	79	51	346	19	14	
- 1	ROAD	John	John & E.	Austin	Robert P.	T.S.	
- 1	₽	Smith	Dodge	Morgan	Kelso	Richards	
- 1							
- 1		80C E.	50C Han.	47A F.S.	18C Jane		
		Fletcher	Chandier	Shearer	M. Gregg	Allen	
1		80B John Lawrence	50B D.	47B D. D.	18B B.F.	15B ()	
1		Clawrence	McCollem	Dickey	Baker	Guy Quimby	
- 1							
		80C B.	50A T.	47C	18A L.S.	15G O	George
1		Hopkins	Richards	J. Lash	Babcock		Garland
- 1		4	9 1	48	17	16	
- 1							
1		Charles	Farley	G. F. Jones	George H Chandler	Thomas Robinson	
1				Oorles	Similare		



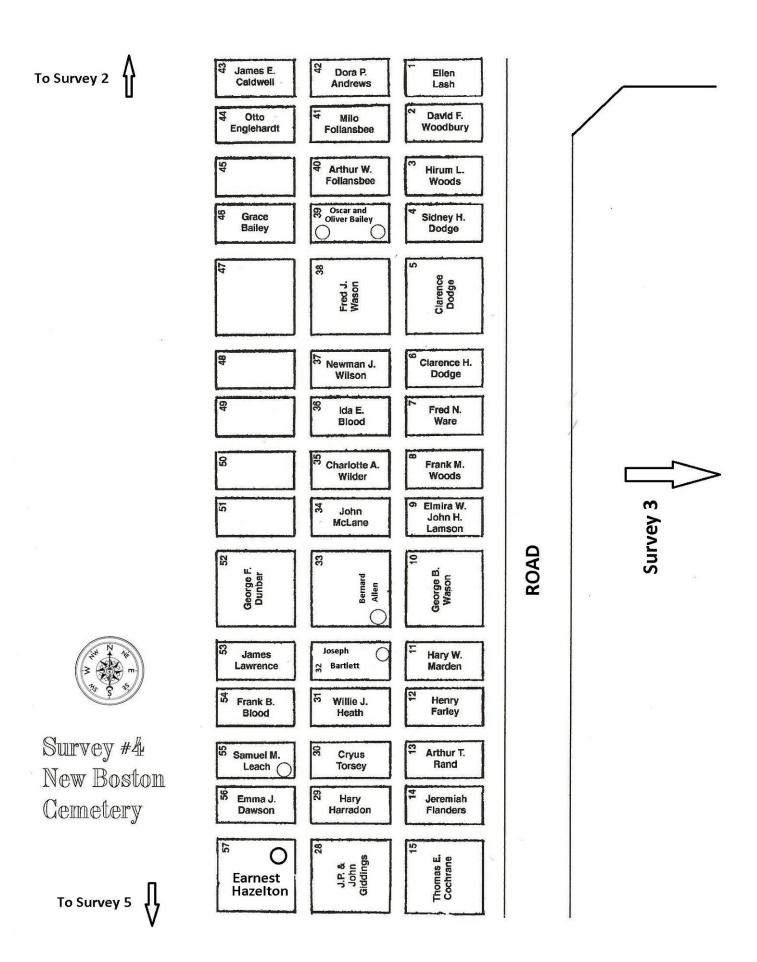
Survey #1 New Boston Cemetery



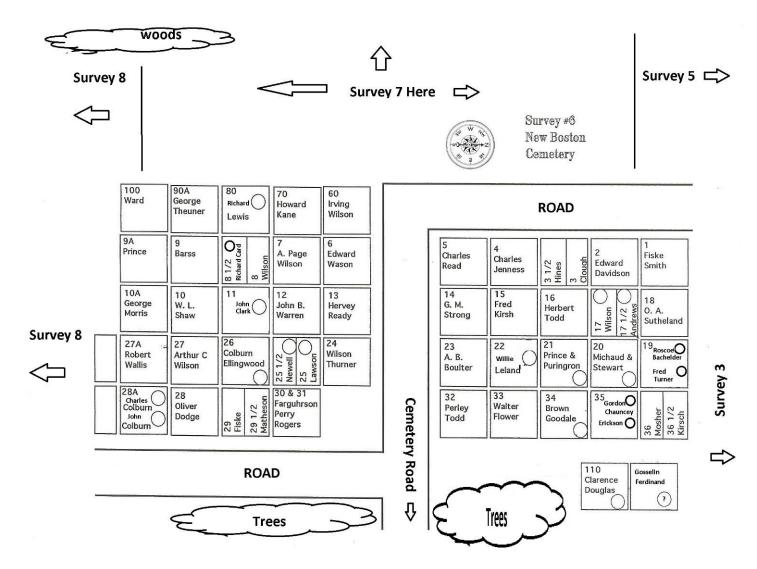




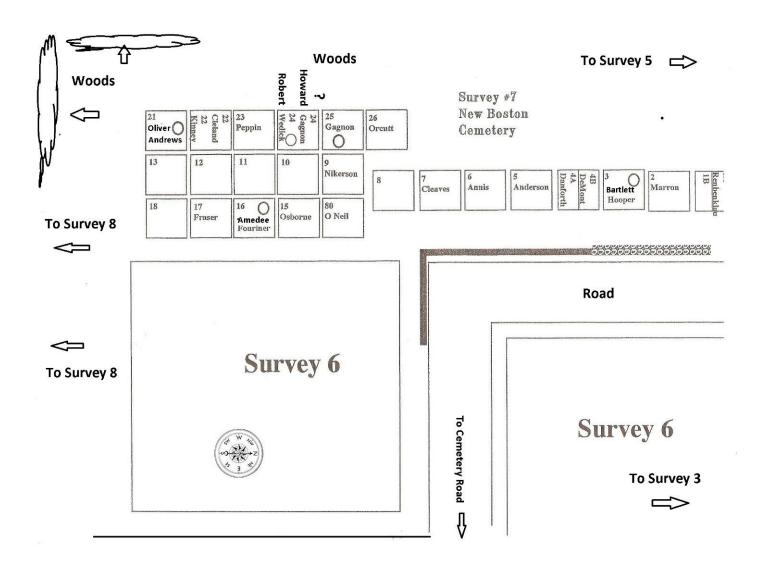





Road



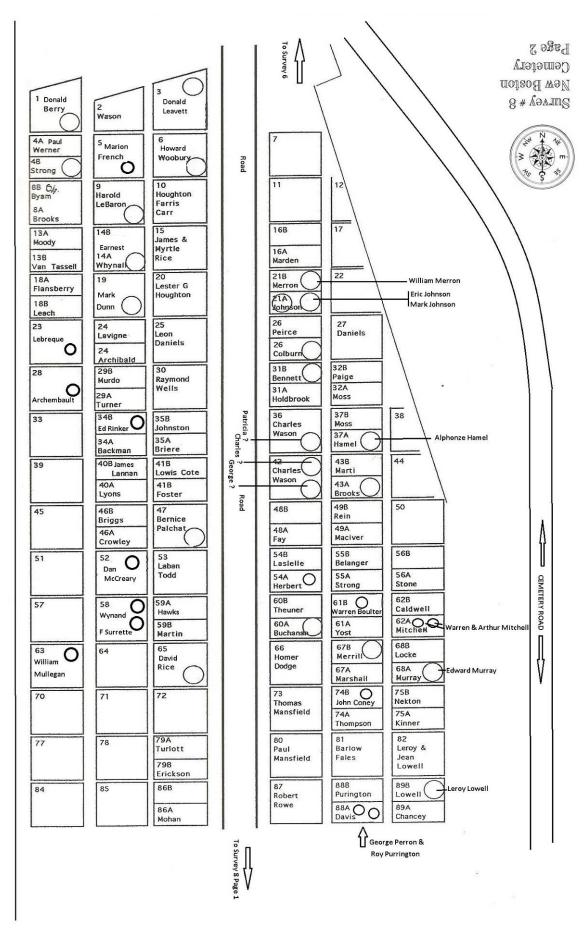
Survey 6



Survey 7



Survey 8 – page 1



Survey 8 – page 2